

EMERGENCY PREPAREDNESS GUIDE OVERVIEW

Mississippians are all too familiar with weathering storms. Whether it be tornadoes or hurricanes, our state experiences active weather throughout most of the year. For this reason, Governor Tate Reeves, the Mississippi Emergency Management Agency and the National Weather Service urge Mississippians to prepare now for potential natural and man-made disasters.

This guide not only contains information to help prepare you and your family for a disaster, but it also has valuable tips of what to do directly following an event. Our goal is to educate the citizens of Mississippi in disaster preparedness, response and recovery to help ensure the safety of each and every Mississippian!



MESSAGE FROM GOVERNOR TATE REEVES





Over the course of her history, Mississippi has seen no shortage of natural disasters. In 2020 alone, our state experienced an active hurricane season, a historic flood, and record-breaking tornadoes. And 2021 is already proving to be an active year for natural disasters – we have already experienced severe winter weather, tornadoes, and flash flooding. As Governor, I am committed to overseeing our emergency response for any disaster that strikes Mississippi. I also urge you to protect yourself and your family and make sure you are prepared for any severe weather that comes our way. Please take advantage of this Mississippi Emergency Management Agency emergency preparedness guide and have necessary plans in place to ensure your safety and the safety of those around you. Be safe and God Bless!



MESSAGE FROM THE MISSISSIPPI EMERGENCY MANAGEMENT AGENCY

Alaph CMclanay

The Mississippi Emergency Management Agency's top priority is the life safety of Mississippians. Through this guide, we hope to better educate our citizens on preparing for the worst of natural disasters.

As Executive Director of MEMA, I hope this guide will prepare you for those dark and stormy days. We urge you to have a disaster supply kit and an action plan. When you're prepared, there is no need to panic. After a disaster, there could be days or even weeks without electricity. MEMA will be there for you, but first, you must help your families by having enough food and water to last you until assistance can arrive.

I'm proud to serve this great state. In 2020 we were hit with a pandemic, a record-breaking hurricane season, and a record-making tornado. Mississippians continue to show their resilience. Please use this guide to better prepare for what lies ahead.



MESSAGE FROM THE NATIONAL WEATHER SERVICE



Mississippi is no stranger to receiving a plethora of weather hazards, ranging from wintry weather, flooding, tropical storms, damaging wind gusts, large hail and of course tornadoes. Mississippi has two peak severe weather seasons, with the primary severe weather peak occurring in the spring, especially during the months of March and April, and the secondary season is during the late fall/early winter, particularly during the months of November and December. In between the aforementioned severe weather seasons, is when Mississippi could experience tropical weather as Hurricane Season occurs from June 1st through November 30th. The variety of weather hazards that Mississippi can experience throughout any given year, brings about the importance of ensuring you have multiple ways of receiving severe weather information and have a safety plan in place. Being prepared is key and we at the National Weather Service in Jackson, Mississippi will always be ready to fulfill our mission to protect life and property.

TABLE OF CONTENTS

- 1 PLAN AND PREPARE
- 8 HURRICANES
- 14 SEVERE STORMS
- 19 AFTER THE STORM
- 27 CONTACTS
- **36 EVACUATION MAP**

Our Goal Is To Bring Calm After The Storm

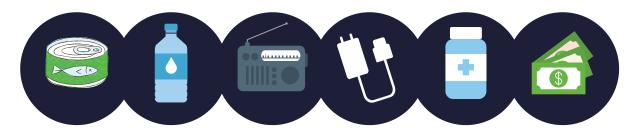




IN A DISASTER, IT MAY BE AS LONG AS 72 HOURS BEFORE FIRST RESPONDERS ARE ABLE TO ASSIST YOU. YOU SHOULD BE PREPARED TO SURVIVE FOR A MINIMUM OF 3 DAYS WITH YOUR OWN DISASTER SUPPLY KIT

PACK A DISASTER KIT

Your kit should contain enough non-perishable food, water and supplies to last a minimum of 72 hours.



YOUR DISASTER SUPPLY KIT SHOULD ALSO INCLUDE:

- Flashlight
- First Aid Kit
- Extra Batteries
- Personal Hygiene Items
- Pet Food and Supplies
- Important Documents

ADDITIONAL REMINDER:

In the event power goes out, plan ahead and have a way to keep all necessary medication cold.



BUILD A DISASTER SUPPLY KIT







FLASHLIGHT











EXTRA BATTERIES

PHONE CHARGER

FIRST AID KIT & **MEDICATION**

EXTRA CASH



PET FOOD & SUPPLIES



FACE MASKS



PERSONAL HYGIENE ITEMS



IMPORTANT DOCUMENTS

DEVELOP A COMMUNICATION PLAN

- **ESTABLISH A WAY TO GET IN TOUCH WITH LOVED ONES**
- DESIGNATE AN EMERGENCY MEETING PLACE IN THE EVENT YOUR FAMILY BECOMES SEPARATED
- APPOINT A FRIEND OR FAMILY MEMBER WHO IS NOT AFFECTED BY THE STORM TO BE A POINT OF CONTACT
- HAVE A WAY TO RECEIVE THE LATEST WEATHER UPDATES



READY?

DISASTER PLANNING FOR THOSE WITH DISABILITIES

WHAT YOU MAY NEED:

- AT LEAST A WEEK-LONG SUPPLY OF PRESCRIPTION MEDICATION
- A COMPLETE LIST OF ALL MEDICATIONS WITH DOSAGE AND ALLERGIES



- DESCRIPTIONS OF REQUIRED ACCOMMODATIONS, MEDICAL CONDITIONS AND/OR FUNCTIONAL NEEDS
- COPIES OF MEDICAL INSURANCE AND MEDICARE CARDS
- EXTRA WHEELCHAIR BATTERIES AND/OR OXYGEN
- CONTACT INFORMATION FOR DOCTORS AND FAMILY MEMBERS WHO SHOULD BE NOTIFIED IF YOU'RE HURT
- HANDHELD ELECTRONIC DEVICES WITH HEADPHONES TO DECREASE AUDITORY DISTRACTIONS



DISASTER PLANNING FOR PETS



INCLUDE TRASH BAGS, CLEANING PRODUCTS, A LEASH AND PET FOOD TO YOUR DISASTER KIT





HAVE YOUR PET WEAR A COLLAR WITH IDENTIFICATION & RABIES TAGS



HAVE A CRATE AVAILABLE



MAKE COPIES OF IMPORTANT DOCUMENTS FROM YOUR VETERINARIAN



PREPARE YOUR HOME FOR A NATURAL DISASTER

TRIM TREES



Cut back tree limbs and branches so that they don't snap off in a windstorm and land on your home or a power line

INSPECT YOUR ROOF



Check your roof for damaged areas that may need to be repaired or replaced

CHECK WINDOWS AND DOORS



Ensure all windows and doors are sealed properly

CLEAN GUTTERS



Remove debris from gutters and downspouts so that rain can flow freely off of your roof

INSURANCE



REVIEW YOUR INSURANCE POLICY TO MAKE SURE YOU HAVE ADEQUATE COVERAGE AND THAT YOU KNOW YOUR DEDUCTABLE



MAKE A PROPERTY INVENTORY LIST OF YOUR VALUABLES, FURNITURE, ELECTRONICS, ETC. AND TAKE PICTURES



HAVE COPIES OF IMPORTANT DOCUMENTS LIKE INSURANCE POLICIES, MORTGAGES AND TITLES IN YOUR DISASTER SUPPLY KIT



A STANDARD HOMEOWNERS INSURANCE POLICY DOES NOT COVER FLOOD DAMAGE!

We encourage homeowners to purchase flood insurance separately





PREPARE FOR PROLONGED POWER OUTAGES

TIPS BEFORE THE STORM



TAKE TIME TO FULLY CHARGE YOUR CELL PHONE

A portable phone charger is a great resource to have when the power goes out. If you have one, make sure it is fully charged as well.

HAVE BATTERIES AND FLASHLIGHTS ON HAND



Provide a flashlight to every member of your household



HAVE A PLAN FOR HOW YOU WILL USE MEDICAL DEVICES POWERED BY ELECTRICITY

DETERMINE AN ALTERNATE WAY TO KEEP REFRIGERATED MEDICATIONS COLD





STOCK UP ON NON-PERISHABLE FOOD AND WATER

MAKE SURE YOU HAVE CASH ON HAND



TIPS AFTER THE STORM

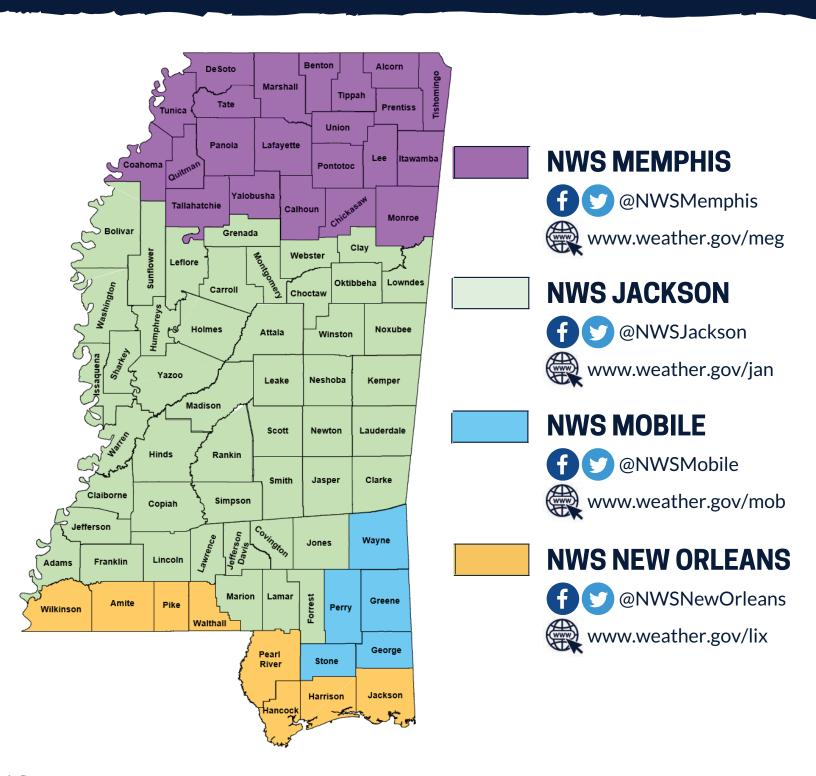
KEEP FREEZERS AND REFRIGERATORS CLOSED

A refrigerator can keep food cold for about 4 hours and a full freezer will keep the temperature for about 48 hours. Use coolers with ice if necessary.

- ONLY USE GENERATORS OUTDOORS
- DO NOT USE A GAS STOVE TO HEAT YOUR HOME
- DISCONNECT ELECTRONICS TO PROTECT FROM SURGES
- **F** STAY AWAY FROM FALLEN POWER LINES

NATIONAL WEATHER SERVICE OFFICES ACROSS MISSISSIPPI

WHICH OFFICE COVERS YOUR COUNTY?



HURRICANES

HURRICANE HAZARDS



WINDS from hurricanes can exceed 150 mph depending on the strength of the storm and can cause major damage to buildings and uproot trees.

STORM SURGE is water pushed ashore by the winds of a tropical cyclone. During Hurricane Katrina, the recorded storm surge in Mississippi was over 27 feet.





INLAND FLOODING is a result of heavy, persistent rain from a hurricane. It can occur far from the coast and long after landfall.

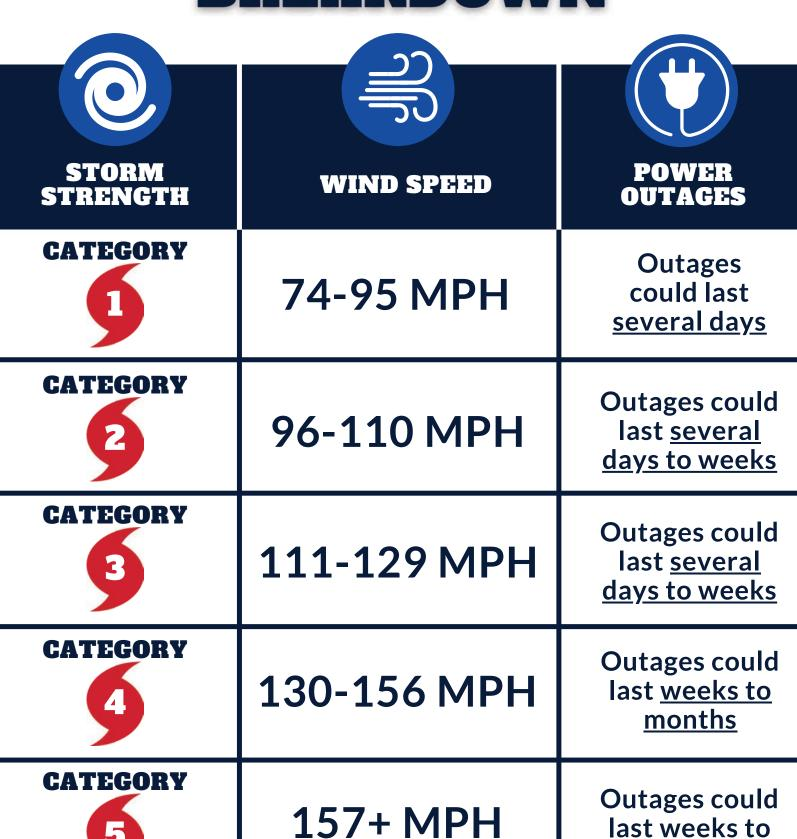
TORNADOES are commonly spawned by landfalling hurricanes. These tornadoes develop very quickly and can result in damage far away from the center.





RIP CURRENTS are strong channels of water flowing away from the shore and can develop even when a tropical system is hundreds of miles offshore.

SAFFIR-SIMPSON SCALE BREAKDOWN



months

WATCHES & WARNINGS FOR TROPICAL SYSTEMS



ISSUED 48
HOURS AHEAD
OF ANTICIPATED
ONSET

ISSUED 36
HOURS AHEAD
OF PREDICTED
ONSET

WATCH

WARNING

STORM SURGE:

Life threatening inundation from rising water moving on shore

STORM SURGE WATCH

<u>POSSIBILITY</u> OF LIFE-THREATENING STORM SURGE

STORM SURGE WARNING

LIFE-THREATENING STORM SURGE IS EXPECTED

TROPICAL STORM:

A tropical cyclone with sustained winds ranging from 39-73 mph

TROPICAL STORM WATCH

TROPICAL STORM CONDITIONS ARE POSSIBLE

TROPICAL STORM WARNING

TROPICAL STORM CONDITIONS ARE EXPECTED

HURRICANE:

A tropical cyclone with sustained winds greater than 74 mph

HURRICANE WATCH

HURRICANE CONDITIONS ARE POSSIBLE

HURRICANE WARNING

HURRICANE CONDITIONS ARE EXPECTED

ACTIONS:

- Prepare your home
- Review your evacuation plan
- Organize your disaster preparedness kit
- Stay up to date with the weather forecast

ACTIONS:

- Finish storm preparations
- Evacuate if directed by local officials
- Make sure your disaster preparedness kit is ready to go



EVACUATION TIPS

BEFORE

- KNOW WHERE YOU WILL GO WHETHER IT IS A FAMILY MEMBER'S HOUSE, A SHELTER OR A HOTEL
- REVIEW YOUR PRIMARY EVACUATION ROUTE AND HAVE A SECONDARY ROUTE PLANNED JUST IN CASE (an evacuation map can be found on page 36)
- MAKE ARRANGEMENTS FOR YOUR PETS
 *Pets are NOT allowed in most shelters
- SEEK INFORMATION FROM LOCAL OFFICIALS REGARDING ROAD CLOSURES AND ADDITIONAL EMERGENCY INFORMATION
- FILL UP YOUR GAS TANK
 AND HAVE CASH ON HAND

ON THE ROAD

- STAY ON OFFICIAL
 EVACUATION ROUTES
 A GPS may misdirect you
 to roads that are closed
- TUNE TO LOCAL RADIO STATIONS FOR EMERGENCY INFORMATION UPDATES

FM Radio Stations:

- Biloxi 90.3
- Bude 88.9
- Meridian 88.1
- Jackson 91.3
- Greenwood 90.9



TAKE YOUR TIME AND BE PATIENT!



2021 TROPICAL CYCLONE NAMES

ANA
BILL
CLAUDETTE
DANNY
ELSA
FRED
GRACE

HENRI
IDA
JULIAN
KATE
LARRY
MINDY
NICHOLAS

ODETTE
PETER
ROSE
SAM
TERESA
VICTOR
WANDA

2022 TROPICAL CYCLONE NAMES

ALEX
BONNIE
COLIN
DANIELLE
EARL
FIONA
GASTON

HERMINE
IAN
JULIA
KARL
LISA
MARTIN
NICOLE

OWEN
PAULA
RICHARD
SHARY
TOBIAS
VIRGINIE
WALTER

Hurricane SEASON

SEVERE STORMS

SEVERE STORM SEAZARDS



A TORNADO is a violent rotating column of air that can have wind speeds over 200 mph. Tornadoes can destroy buildings, flip cars, and create deadly flying debris.

LIGHTNING is a giant spark of electricity that occurs in all thunderstorms. On average, the United States experiences about 25 million lightning strikes a year.





HAIL is a type of precipitation consisting of solid ice that forms inside severe thunderstorms. Hailstones can be as small as a pea or as large as a grapefruit.

FLASH FLOODING is caused by heavy or excessive rainfall in a short period of time. Six inches of fast-moving water can knock a person off his or her feet.





DAMAGING WINDS that are not associated with rotation are called 'straight-line' winds and can exceed 100 mph. Straight-line winds can be just as destructive as tornadoes.

SEVERE THUNDERSTORM —RISK CATEGORIES—

STAYING AHEAD OF THE STORMS

SEVERE RISK CATEGORIES DEFINITION OF RISK POSSIBLE HAZARDS

LEVEL 1 'MARGINAL' RISK

ISOLATED SEVERE THUNDERSTORMS ARE POSSIBLE

- Winds 40-60 mph
- Hail up to 1"
- Low tornado risk

Limited in duration

LEVEL 2 'SLIGHT' RISK SEVERE
THUNDERSTORMS
ARE POSSIBLE

- One or two tornadoes
- Reports of strong winds
- Hail ~ 1", isolated 2"

Short-lived storms

LEVEL 3 'ENHANCED' RISK NUMEROUS SEVERE THUNDERSTORMS ARE POSSIBLE

- A few tornadoes
- Several reports of wind damage
- Damaging hail 1-2"

LEVEL 4 'MODERATE' RISK WIDESPREAD SEVERE THUNDERSTORMS ARE LIKELY

- Strong tornadoes
- Widespread wind damage
- Destructive hail 2"+

LEVEL 5 'HIGH' RISK WIDESPREAD SEVERE THUNDERSTORMS ARE EXPECTED

- Tornado outbreak
- Extreme wind damage
- Destructive hail 2"+

Long-lived & very intense

Days ahead of a severe weather event, meteorologists will share convective outlook graphics. This graphic displays up to five different colors representing risk levels of an upcoming severe weather event.

WATCHES & WARNINGS **FOR SEVERE WEATHER**



ISSUED HOURS AHEAD OF POSSIBLE STORMS

ISSUED MINUTES

AHEAD OF IMMINENT STORMS

WATCH

WARNING

SEVERE THUNDERSTORM:

Capable of producing winds of at least 58 mph, 1 inch hail or greater and a tornado

SEVERE THUNDERSTORM WATCH

CONDITIONS ARE FAVORABLE FOR SEVERE STORMS TO DEVELOP

SEVERE THUNDERSTORM WARNING

A SEVERE STORM HAS **FORMED AND IS IMMINENT**

TORNADO:

A violent, rotating column of air with winds ranging from 65 to over 200 mph

TORNADO WATCH

CONDITIONS ARE FAVORABLE FOR TORNADOES TO DEVELOP

TORNADO WARNING

A TORNADO HAS **FORMED AND IS IMMINENT**

FLASH FLOOD:

Caused by heavy, or excessive rainfall in a short period of time

FLASH FLOOD WATCH

CONDITIONS ARE FAVORABLE FOR FLASH FLOODING TO OCCUR

FLASH FLOOD WARNING

DANGEROUS FLASH FLOODING IS OCCURING

MULTIPLE **WAYS TO**

RECEIVE WARNINGS!

ACTIONS:

- Remain alert
- Review your severe weather plan
- Monitor weather conditions

ACTIONS:

- Take action immediately!
- Seek shelter in an interior room of a sturdy structure away from windows

HAVE MULTIPLE WAYS TO RECEIVE WARNINGS







NOAA WEATHER RADIO

LOCAL TV & RADIO

OUTDOOR SIRENS







WIRELESS EMERGENCY ALERTS

WEATHER APPS

WHERE TO GO DURING A TORNADO WARNING

- SEEK SHELTER INSIDE IMMEDIATELY
 IN A BASEMENT OR STORM SHELTER
- IF YOU DON'T HAVE A BASEMENT OR STORM SHELTER, MOVE TO AN INTERIOR ROOM OF A STURDY STRUCTURE ON THE LOWEST LEVEL WITH NO WINDOWS TO THE OUTSIDE
- EXTERIOR ROOMS WITH WINDOWS OR DOORS TO THE OUTSIDE ARE NOT SAFE
- ROOMS ON THE TOP OR SECOND FLOOR ARE <u>NOT</u> SAFE

DO NOT LEAVE YOUR SAFE PLACE UNTIL THE TORNADO WARNING HAS EXPIRED FOR YOUR AREA!

AFTER THE STORIM



WHAT TO DO AFTER THE STORM

KEY SAFETY TIPS AFTER THE STORM

- STAY OFF THE ROADS UNLESS TRAVEL IS ABSOLUTELY NECESSARY
- IF YOU COME ACROSS FALLEN POWER LINES, STAY BACK AT LEAST 500 FEET AND DO NOT TOUCH THE LINES
- WHEN USING A GENERATOR, KEEP IT OUTSIDE. NEVER RUN A GENERATOR IN THE HOUSE OR GARAGE
- STAY OUT OF DAMAGED BUILDINGS AND WAIT TO RE-ENTER UNTIL IT'S DEEMED SAFE

HELP

WHO TO CALL:

• FOR LIFE-THREATENING SITUATIONS, CALL 911



 THOSE WITH DISABILITIES CAN CALL 'LIFE OF MS' AT 601-969-4009 OR 1-800-748-9398 (V/TDD) FOR HELP

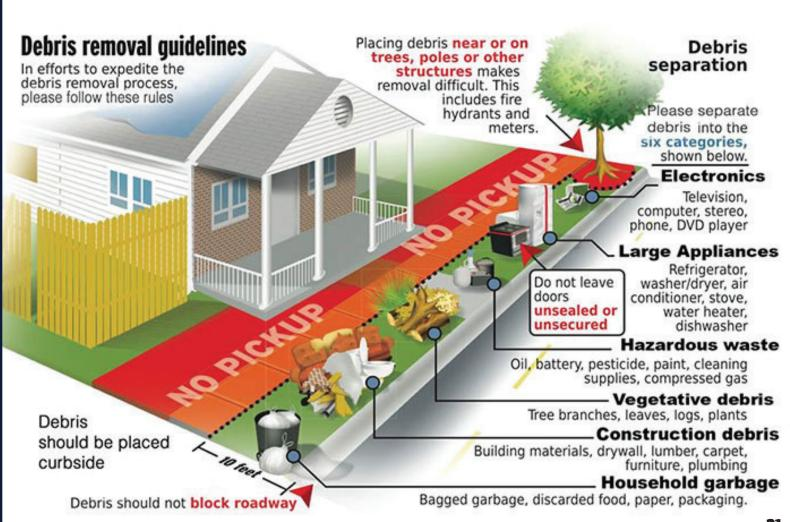


WHAT TO DO IF ——YOUR HOME IS DAMAGED

- TAKE PICTURES OF THE DAMAGE TO YOUR HOUSE AND ITS **CONTENTS FOR INSURANCE PURPOSES**
- CALL YOUR INSURANCE AGENT TO BEGIN THE PROCESS OF FILING **A CLAIM**
- REPORT THE DAMAGE TO LOCAL OFFICIALS:
 - BY PHONE Call your County Emergency Management Agency Phone numbers can be found on page 29

OR

2 ONLINE - Use MEMA's 'Self Report' tool Visit: <u>msema.org/contact/crisistrack/</u> and select your county



IF YOU ARE IN NEED OF RESOURCES, CALL YOUR COUNTY EMERGENCY MANAGEMENT AGENCY

A FULL CONTACT LIST CAN BE FOUND ON PAGE 29



MISSISSIPPI BUSINESS EMERGENCY OPERATIONS CENTER



The MSBEOC is an online platform for information sharing within the business community and MEMA to assist those in need of resources following a disaster.

ALL businesses that would like to help with disaster response efforts are encouraged to register at msbeoc.msema.org

BEWARE OF SCAMS FOLLOWING DISASTERS

COMMON POST-DISASTER FRAUD PRACTICES AND SCAMS INCLUDE:

1 FAKE OFFERS OF STATE AID

MEMA does not send direct payments to homeowners following a disaster. Legitimate, available resources will be available on our website: www.msema.org

2 PHONY HOUSING INSPECTORS

Fake housing inspectors may claim to represent state or local government agencies. Ask to see the inspector's identification badge.

3 ILLEGITIMATE GOVERNMENT WORKERS

You may be contacted by scam artists posing as disaster workers who are seeking money for services. **State and local disaster** workers **DO NOT accept money**.

FRAUDULENT CHARITABLE SOLICITATIONS

Criminals often send fraudulent communications through email or social media designed to solicit contributions. A list of reputable charities that are approved by the Better Business Bureau's Wise Giving Alliance is available at www.give.org

5 FAKE TEXTS AND SOCIAL MEDIA POSTS

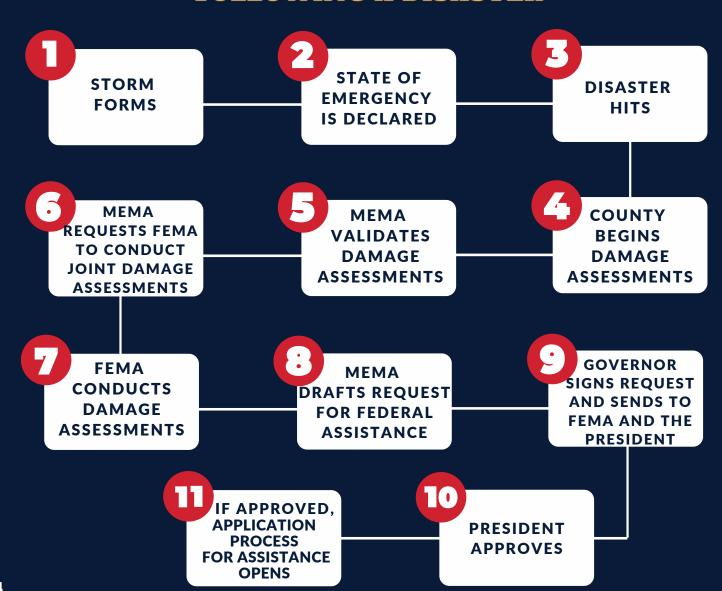
If any type of assistance becomes available following a disaster, MEMA will share the information on our website and official social media pages.

IF YOU BELIEVE YOU ARE A VICTIM OF A SCAM OR IDENTITY THEFT, REPORT IT TO YOUR LOCAL POLICE OR CONTACT THE OFFICE OF THE MISSISSIPPI ATTORNEY GENERAL AT 601-359-4230

RECOVERY — FOLLOWING A DISASTER

Depending on the severity of a disaster and the extent of the damage, federal assistance <u>could</u> become available to homeowners, renters, business owners, local governments and/or certain private nonprofits. However, <u>federal assistance is not guaranteed!</u>

A STEP BY STEP EXPLANATION OF HOW THE STATE REQUESTS FEDERAL ASSISTANCE FOLLOWING A DISASTER



TYPES OF POSSIBLE FEDERAL ASSISTANCE FOLLOWING A DISASTER

FEMA INDIVIDUAL ASSISTANCE

WHO'S ELIGIBLE:

Individuals and families who sustained loss after a disaster for declared counties

HOW TO BECOME ELIGIBLE:

A Major Disaster Declaration for Individual Assistance must be declared by the President for your county following the disaster.

ASSISTANCE MAY INCLUDE:

- Grants to help pay for temporary housing
- Emergency home repairs
- Uninsured or underinsured personal property losses
- Medical expenses cause by the disaster
- Other serious disasterrelated expenses

2 F

FEMA PUBLIC ASSISTANCE

WHO'S ELIGIBLE:

Local and state governments as well as certain nonprofits for declared counties

 FEMA can provide up to 75% reimbursement for eligible costs

HOW TO BECOME ELIGIBLE:

A Major Disaster Declaration for Public Assistance must be declared by the President for your county following the disaster.

ASSISTANCE MAY INCLUDE:

- Emergency protective measures
- Debris removal
- Infrastructure repairs or replacement needed due to disaster-related damage

TYPES OF POSSIBLE FEDERAL ASSISTANCE FOLLOWING A DISASTER



SBA HOME DISASTER LOANS

WHO'S ELIGIBLE:

Homeowners/renters who sustained damage & live in an SBA disaster-declared county.

HOW TO BECOME ELIGIBLE:

The Small Business

Administration must approve a disaster declaration for your county following the disaster.

HOW CAN THE LOAN BE USED?

Can be used to repair or replace disaster-damaged real estate and/or personal property

LOAN AMOUNT LIMITS:

Up to \$200,000 for repair/replacement of real estate and up to \$40,000 for personal property



WHO'S ELIGIBLE:

Businesses and private nonprofits that sustained damage in an SBA disaster declared county.

HOW TO BECOME ELIGIBLE:

The Small Business

Administration must approve a disaster declaration for your county following the disaster.

HOW CAN THE LOAN BE USED?

Can be used to repair or replace disaster-damaged property owned by the business including real estate and inventories

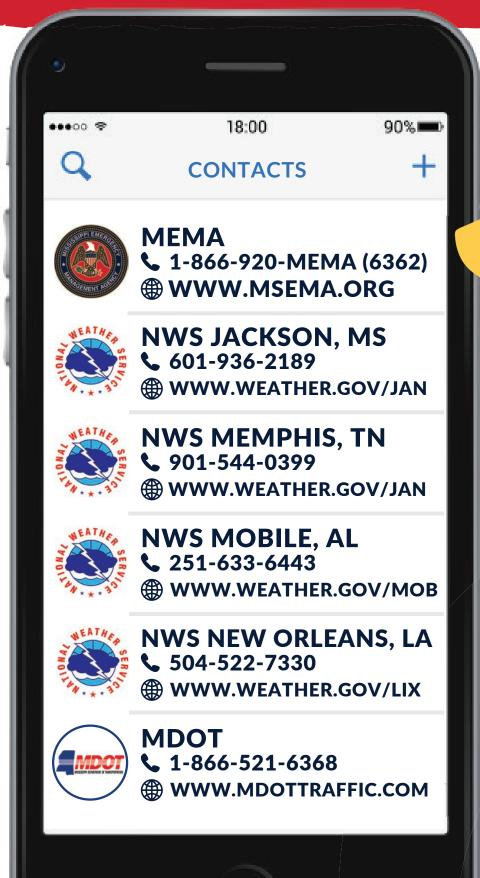
LOAN AMOUNT LIMITS:

Up to \$2 million for businesses and private nonprofits



CONTACTS

IMPORTANT CONTACT INFORMATION





	ANAGEMENT AGENCY CONTACT LIST			
COUNTY	PHONE NUMBER	COUNTY	PHONE NUMBER	
ADAMS	601-442-7021	CLAY	662-494-2088	
ALCORN	662-286-7737	СОАНОМА	662-624-3041	

COPIAH 601-894 - 1658 **AMITE** 601-657-1011

ATTALA COVINGTON 601-765-6687 662-289-5322

662-224-6338 **BENTON DESOTO** 662-469-8017

BOLIVAR 662-843-2300 **FORREST**

601-544-5911 601-384-1720

FRANKLIN CALHOUN 662-983-0257

GEORGE 601-947-7557 **CARROLL** 662-237-9268

CHICKASAW 662-448-1012 **GREENE** 601-394-5627

662-285-9705 **GRENADA** 662-226-1076 **CHOCTAW**

CLAIBORNE HANCOCK 601-437-4684 228-255-0942

CLARKE 601-776-2256 **HARRISON** 228-865-4002



	MANAGEMENT AGENCY CONTACT LIST			
COUNTY	PHONE NUMBER	COUNTY	PHONE NUMBER	
HINDS	601-960-1476	LAMAR	601-794-5378	
HOLMES	662-235-5126	LAUDERDALE	601-482-9852	
HUMPHREYS	662-247-0457	LAWRENCE	601-587-7664	

ISSAQUENA 662-907-1960 **LEAKE** 601-267-5757

662-432-2950 **ITAWAMBA** 662-862-9616 LEE

JACKSON LEFLORE 228-769-3111 662-453-1428

JASPER 601-764-3800 LINCOLN 601-833-8561

JEFFERSON 601-786-8422 **LOWNDES** 662-329-5110

JEFFERSON 601-859-4188 601-792-5377 **MADISON**

DAVIS JONES 601-649-3535 **MARION** 601-736-9627

MARSHALL KEMPER 601-527-2393 662-551-6146

LAFAYETTE 662-234-5667 **MONROE** 662-369-3683



REAL PROPERTY OF THE PARTY OF T	ANAGEMENT ACCONTACT LI		CENCY
COUNTY	PHONE	COUNTY	PHONE

COUNT	
COOMI	ш

MONTGOMERY

662-283-1121

QUITMAN

662-326-7909

MBCI

601-656-0620

RANKIN

601-825-1499

NESHOBA

601-656-3121

601-635-4301

SCOTT

601-469-4100

NEWTON

662-726-5111

SHARKEY

662-873-4355

NOXUBEE

SIMPSON

601-847-3434

OKTIBBEHA

662-338-1076

SMITH

601-782-9151

662-487-2430

STONE

PANOLA

601-795-3058

SUNFLOWER

662-887-6253

601-928-3077

PEARL RIVER

662-647-2540

PERRY **PIKE**

601-964-8474

TALLAHATCHIE

662-562-5012

601-684-3564 662-509-8585 **TATE**

662-837-4432

PONTOTOC

PRENTISS 662-728-8198 **TIPPAH**

TISHOMINGO

662-423-7028



COUNTY

PHONE NUMBER

TUNICA

662-363-4012

UNION

662-534-1992

WALTHALL

601-827-5116

WARREN

601-636-1544

WASHINGTON

662-335-1945

WAYNE

601-735-2184

WEBSTER

662-552-7007

WILKINSON

601-645-2828

WINSTON

662-773-3651

YALOBUSHA

662-675-2556

YAZOO

662-746-1569

DISASTER SUPPLY KIT CHECKLIST

3 gallons of water per person
Peanut butter
Dried or canned meats
Crackers
avanala havaldu, cavaal
granola bars/dry cereal
Canned food
Flashlight & batteries
Pet food
First aid kit
tygiene Items

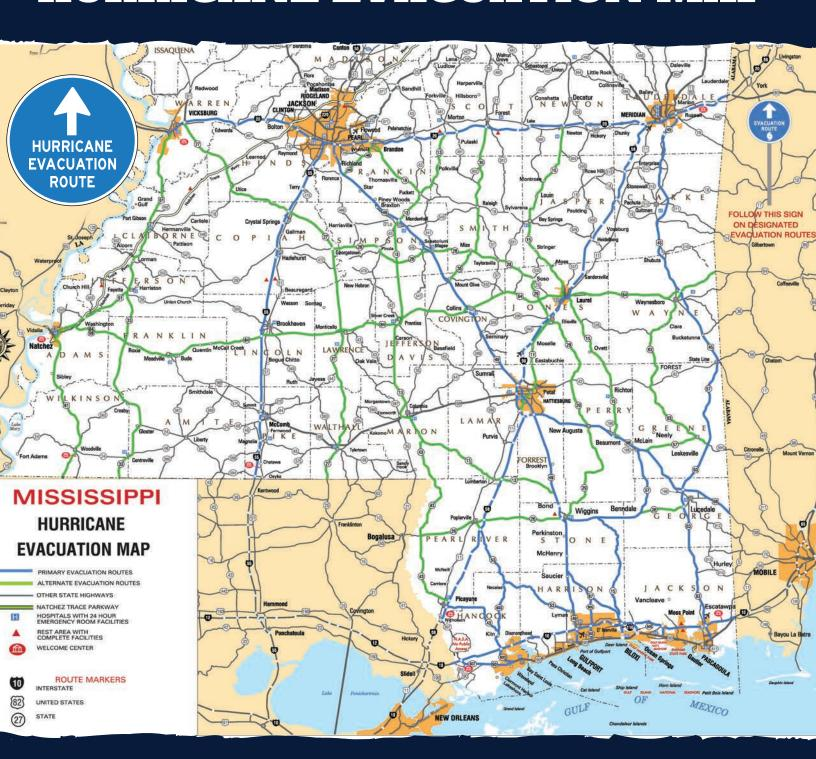
ADDITIONAL DISASTER SUPPLY KIT ITEMS

weather radio
Extra cash
Copies of medical, home &
car insurance documents
Birth certificates
Social security card
marriage license
Passport
waterproof bag for
waterproof bag for important documents
Can opener



YOUR EMERGENCY CONTACT LIST

MISSISSIPPI'S HURRICANE EVACUATION MAP





DOWNLOAD the FREE MDOT Traffic Mobile App from the App Store or Google Play