FEMA National Watch Center

Daily Operations Briefing

Friday, December 31, 2021 8:30 a.m. ET



National Current Ops / Monitoring

New Significant Incidents / Ongoing Ops

Bolder County, CO – Wildfires

Hazard Monitoring

- Severe Thunderstorms Southern Plains to Ohio Valley
- Heavy Rain/Flash Flooding Plains, Mississippi to Ohio River Valley

Disaster Declaration Activity

FMAG Approved – Marshall Fire, CO

Event Monitoring

- 2021 New Year's Eve Celebrations Nationwide
- 2022 Tournament of Roses / Rose Bowl Game Pasadena, CA
- 2022 State of the Union Address Washington, DC
- 2022 Consumer Electronics Show Las Vegas, NV



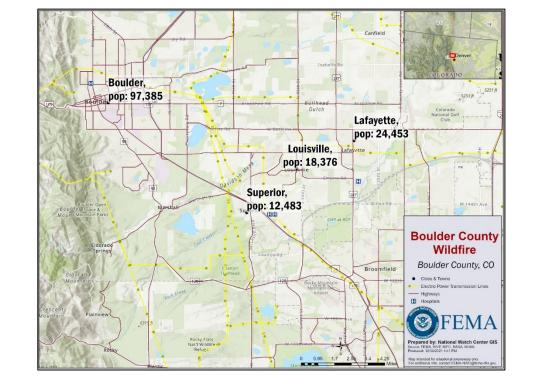
Marshall Fires - Colorado

Fire Name	ENAAC #	Acres Burned	Percent Contained	Evacuations	Struc	Fatalities /			
(County, ST)	FMAG #				Threatened	Damaged	Destroyed	Injuries	
Marshall (Boulder, CO)	XXXX-FM-CO	1,000+	0%	M: 30k	H: 5,000	H: 0	H: 370 (210 unconfirmed)	0/0	
				V: 0	0: 0	0: 0	0: 0		

Situation: The fire began on Dec 30 and is burning on state and private land in and around the communities of Superior (pop. 12.4k), and Louisville (pop. 18.3k), CO and has burned in excess of 1,000 acres. The fire is 0% contained. Fire is also threatening buildings, infrastructure, utilities (one major transmission line and Belmont Power Plant), equipment, and Avista Hospital.

Response:

- Governor of Colorado has declared a State of Emergency; activated
 National Guard (approx. 24 people)
- FMAG approved Dec 30
- CO EOC at Full Activation (COVID-19)
- Region VIII RWC and NWC continue to monitor





Bolder County, CO Wildfires

<u>Situation:</u> The Marshall Fire has burned about 1,600 acres. Nearly 600 homes have been destroyed along with hotels, shopping centers and businesses. The fire activity is constantly changing and highly impacted by the weather. The winds will decrease through the evening, but forecasters are anticipating continued, occasional gusts.

Lifeline Impacts: (as of 2:49a.m. ET, FEMA Region VIII and Talking points)

Safety & Security:

 Mandatory Evacuations for portions of Boulder, CO (pop. 108k); approx. 45k have evacuated; 7 Evacuation Centers established

Food, Water, Shelter

- Four (4) shelters established, unknown number of occupants
- Louisville under boil water advisory
- NGO's are establishing feeding centers today

Health & Medical:

- No fatalities reported, one (1) injury
- Avista Adventist Hospital evacuated

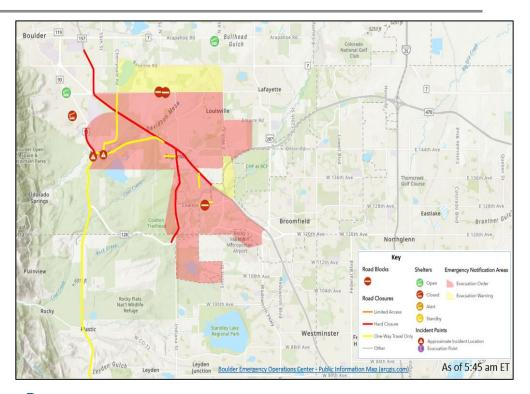
Energy:

Boulder County: 14.7k (20%) customers without power (DOE Eagle-I, as of 5:15 a.m.
 ET)

Transportation:

- Denver International Airport under FAA Instrument Flight Rules (IFR) regulations for low visibility due to smoke; delays occurring
- Numerous road closures and directional evacuation routes in impacted areas



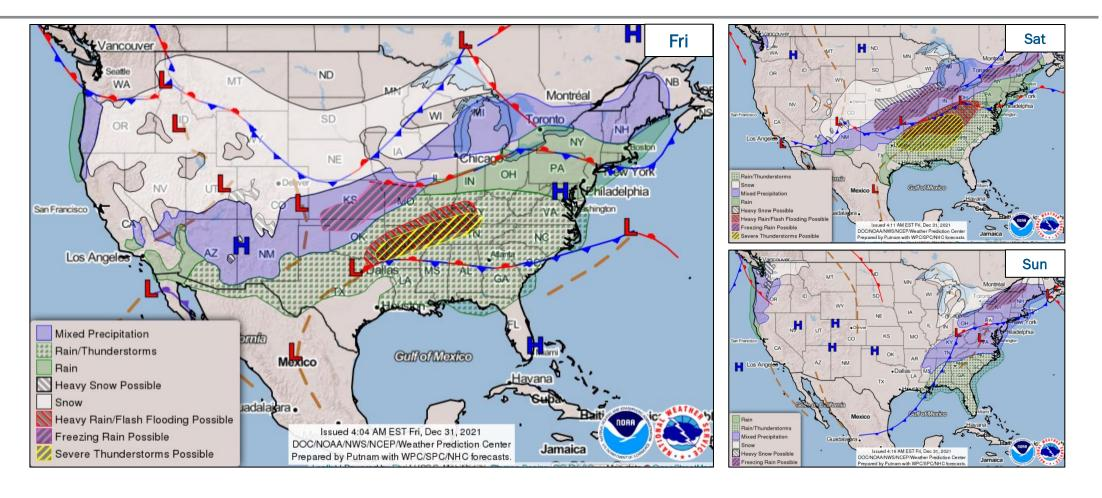


Response:

- Boulder EOC at Full Activation (wildfires)
- CO EOC at Full Activation (COVID-19)
- CO Governor declared State of Emergency; Approved: FMAG Marshall Fire;
 National Guard activated
- FEMA Region VIII coordinating with CO DHSEM; Enhanced Watch (9:00 am ET)
- FEMA Region VIII & FEMA NWC continue to monitor

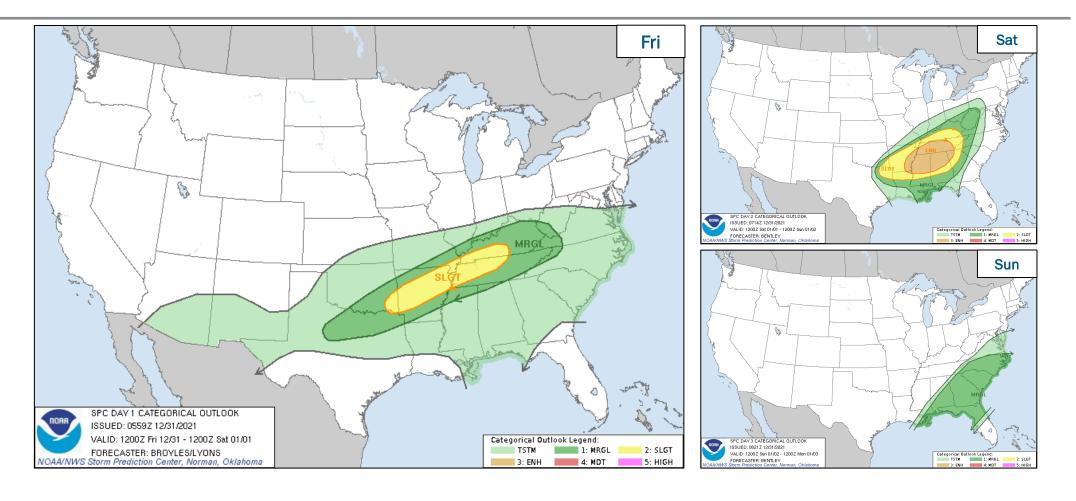
 National Watch Center

National Weather Forecast



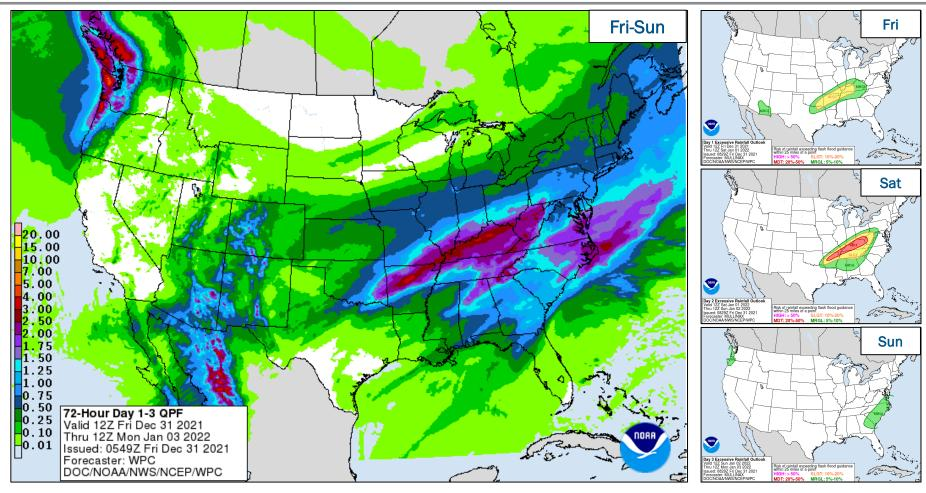


Severe Weather Outlook



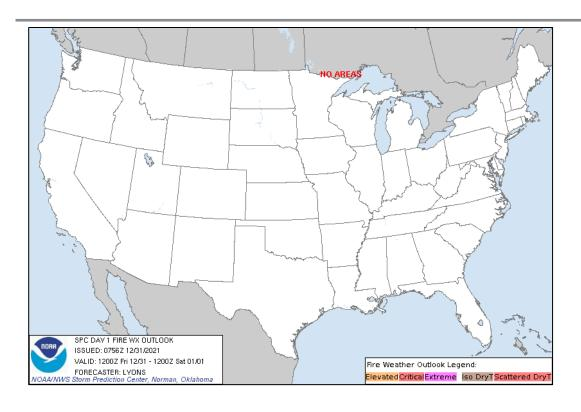


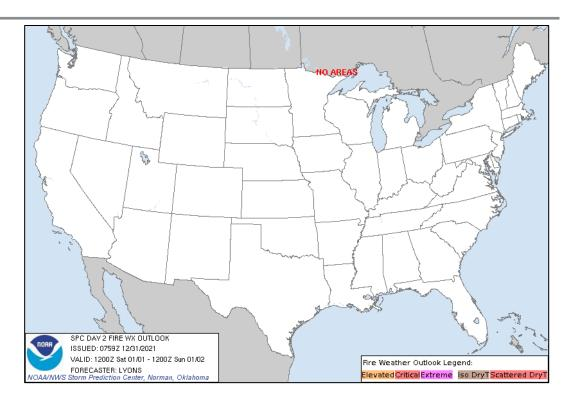
Precipitation & Excessive Rainfall





Fire Weather Outlook

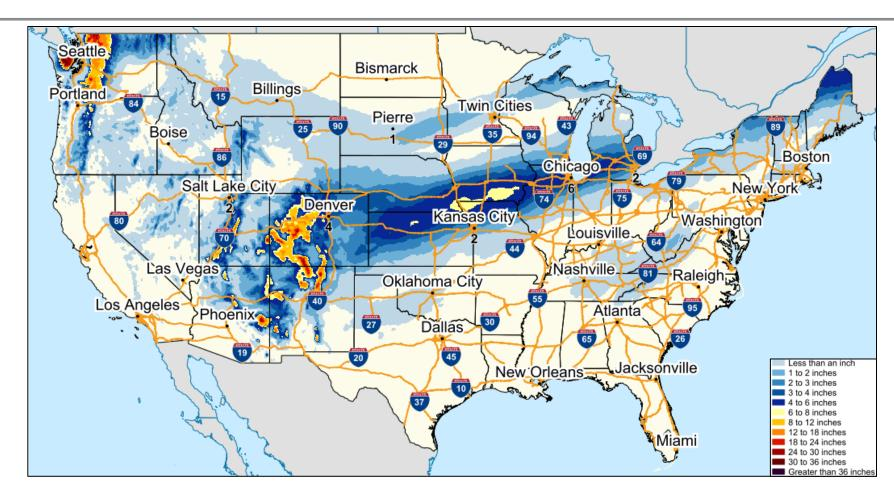




Today Tomorrow

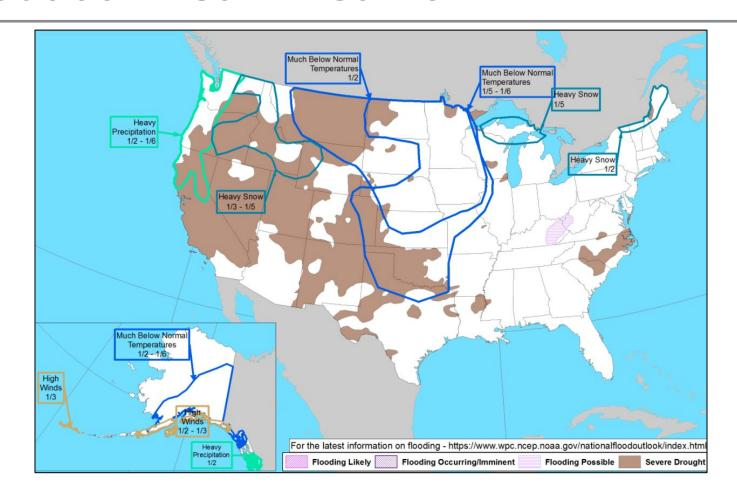


Forecast Snowfall





Hazards Outlook - Jan 2-Jan 6

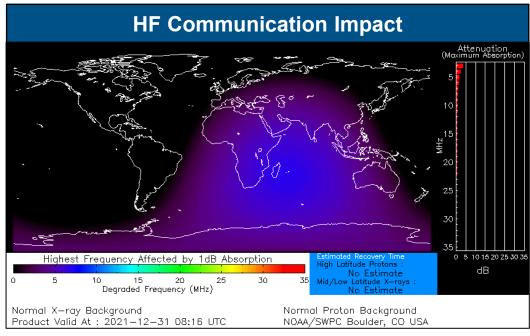


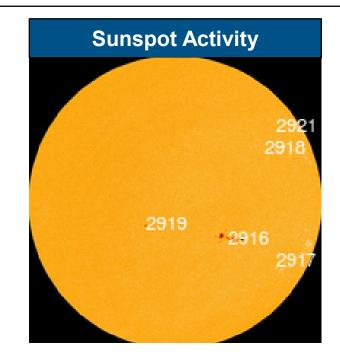


Space Weather Outlook

	Space Weather Activity	Geomagnetic Storms	Solar Radiation	Radio Blackouts	
Past 24 Hours	None	None	None	None	
Next 24 Hours	None	None	None	None	

For further information on NOAA Space Weather Scales refer to: http://www.swpc.noaa.gov/noaa-scales-explanation
For further information on Sunspot Activity refer to: https://www.swpc.noaa.gov/phenomena/sunspotssolar-cycle







Joint Preliminary Damage Assessments

RADION I	State /	Insident	IA	Number of (Counties	Chart Fred
	Location	Incident	PA	Requested	Complete	Start - End
I ME	Coastal Storm	IA	0	0	N/A	
	Oct 30-31	PA	4	1	11/8 - TBD	
IV TN	Severe Storms, Straight Line Winds, and Tornadoes Dec 11	IA	18	16	12/21 - TBD	
		PA	14	4 (+4)	12/27 - TBD	
IX HI	Severe Weather, Flooding, and Landslides	IA	1	0	1/4 - TBD	
	Dec 5-8	PA	3	1	12/19 - TBD	

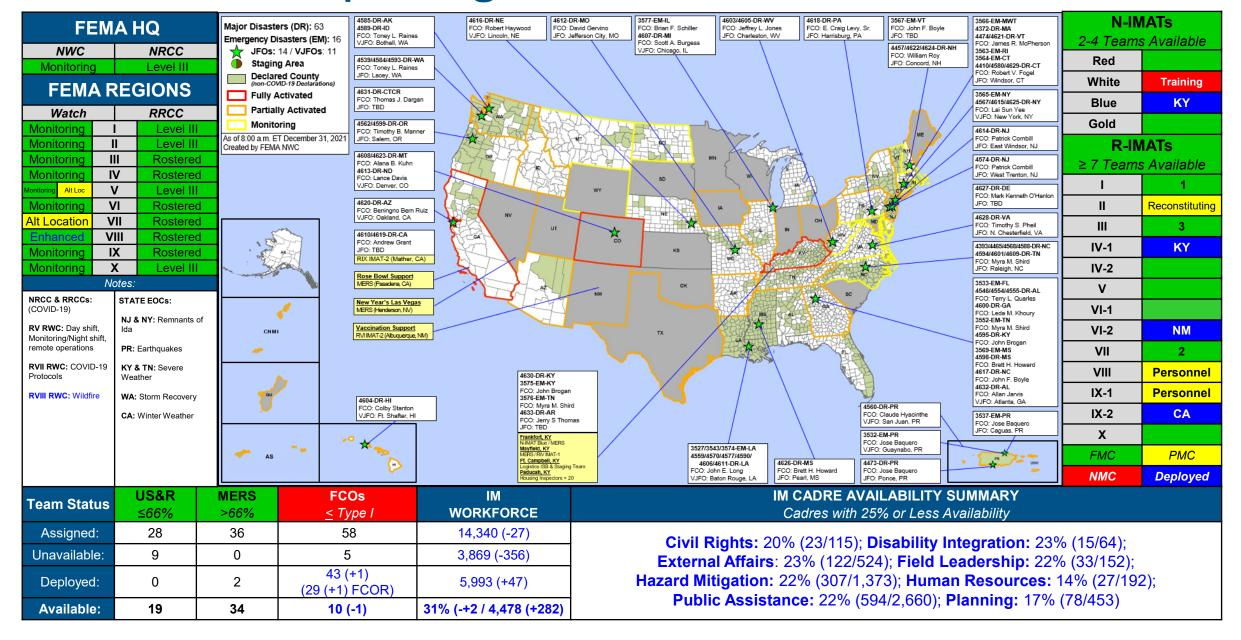


Declaration Requests in Process – 4

State / Tribe / Territory - Incident Description	Туре	IA	PA	НМ	Requested
WA – Severe Storms, Straight-Line Winds, Flooding, Landslides, and Mudslides	DR	Х	Х	Х	Dec 17
AK – Severe Winter Storms, Straight-Line Winds, Flooding, Landslides, and Mudslides	DR		Х	Х	Dec 28
TN – Severe Storms, Straight-Line Winds, and Tornadoes	DR	Х	Х	Х	Dec 28
MO – Severe Storms, Straight-Line Winds, and Tornadoes	DR		Х	Х	Dec 28



FEMA Common Operating Picture





Helping people before, during, and after disasters.



Scan to subscribe to this briefing.