FEMA National Watch Center Daily Operations Briefing

Thursday, September 9, 2021 8:30 a.m. ET



National Current Ops / Monitoring

 New Significant Incidents / Ongoing Ops Tropical Cyclone Ida - Recovery Wildfire Activity - Western U.S. Caldor Fire - CA 	 Hazard Monitoring Heavy rain and flash flooding possible – Northeast Critical fire weather –Northern Plains Tropical Activity Atlantic: Hurricane Larry (CAT 2) Tropical Depression Mindy Disturbance 1: Low (30%) Disturbance 2: Medium (50%) Eastern Pacific: Tropical Storm Olaf Disturbance 1: Medium (50%)
 Disaster Declaration Activity Approved: Major Disaster Declaration – NC Request: Major Disaster - PA 63 Amendments issued 	Event Monitoring • United Nations General Assembly



Tropical Outlook – Five Day

Central Pacific



Eastern Pacific



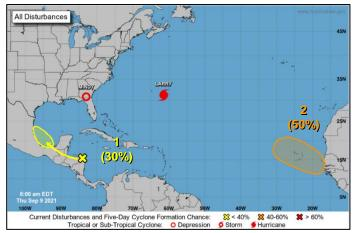
<u>Tropical Storm Olaf</u> (Advisory #7A as of 8:00 a.m. ET)

- 185 miles SE of Cabo San Lucas, Mexico
- Moving NNW at 6 mph
- Maximum sustained winds 70 mph
- Expected to become a hurricane later today
- Tropical storm force winds extend 115 miles

Disturbance 1 (as of 8:00 a.m. ET)

- Expected to form south of the southern coast of Mexico over the weekend
- Tropical depression could form late this weekend or early next week
- Formation chance: 48 hours: Low (near 0%);
 5 days: Medium (50%)

Atlantic



Hurricane Larry (CAT 2) (Advisory #35A as of 8:00 a.m. ET)

- 210 miles ESE of Bermuda
- Moving NNW at 16 mph
- Maximum sustained winds 100 mph

Tropical Depression Mindy (Advisory #3 as of 5:00 a.m. ET)

See next slide

Disturbance 1 (as of 8:00 a.m. ET)

- Forecast to emerge over the southern Bay of Campeche on Saturday
- Formation chance: 48 hours: Low (near 0%);
 5 days: Low (30%)

Disturbance 2 (as of 8:00 a.m. ET)

- Expected to emerge off western coast of Africa
- Tropical depression could form by early next week
- Formation chance: 48 hours: Low (near 0%);5 days: Medium (50%)



Tropical Depression Mindy – Atlantic

Situation: (Advisory #3,as of 5:00 a.m. ET)

- 80 miles SSE of Valdosta, GA
- Maximum sustained winds 35 mph
- Moving NE at 20 mph
- Expected to move across southeastern GA and this morning, and over the western Atlantic by late morning or early this afternoon
- Gradual weakening is expected on Friday
- Storm total rainfall of 2 to 4 inches with isolated maximum of 6 inches possible across southern GA and coastal SC through this morning; may produce isolated to scattered flash, urban, and small stream flooding
- A tornado or two is possible over portions of north FL and far south GA through this morning

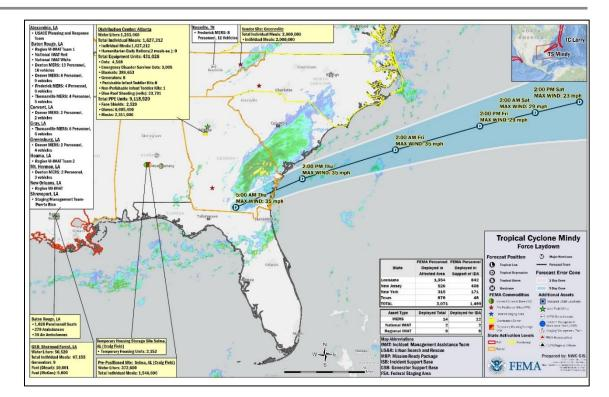
Impacts

- FL: Some street flooding in Leon County
- Minimal power outages

Response

- FL and SC EOCs at Normal Operations
- GA EOC at Partial Activation (COVID)
- Region IV RWC is monitoring





Tropical Cyclone Ida – Region VI 🖪 🙆 🗐 🗐 🗐 🗐

Lifeline Impacts: (Tropical Cyclone Ida SLB as of 6:00 a.m. ET, Sep 9)

Food, Water, Shelter:

- LA: 201 (-22) Boil Water Advisories in effect impacting 572k (-13) people; 31 (-12) water system outages affecting 44k (-18) people
- LA: 13 (-2) shelters open with 1,527 (-57) occupants (ARC Midnight Shelter Count as of 7:00 a.m. ET)
- U.S. Army Corps of Engineers (USACE) temporary roofing mission right-of-entries: 46,056 registered; 951 assessed; first temporary roof installed on Sep 8

Health and Medical:

LA: 15 hospitals fully evacuated; 12 (-6) hospitals on generator power; 13 (-8) nursing homes fully evacuated; 25 (-10) nursing homes on generators; 46 (-1) assisted living facilities fully evacuated, 19 (-2) on generators

Energy:

- LA: 265k (-80k) (12%, -4) customers without power (DOE Eagle-I as of 6:30 p.m. ET)
- Most Entergy LA areas, including New Orleans East and Orleans Parish, were expected to be restored Sep 8; full restoration to heavily impacted areas by Sep 29-30
- USACE. 182 power assessments completed, 25 installations in progress, 63 installations complete

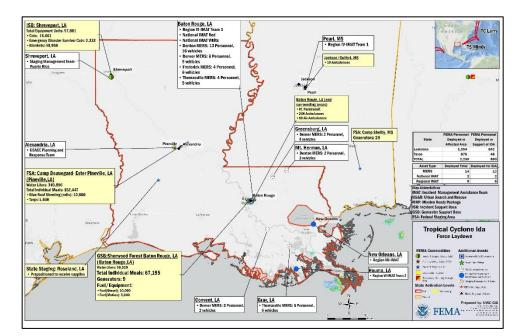
State / Local Response:

LA EOC at Full Activation (TC Ida and COVID)

FEMA Region VI Response:

- RRCC at Level III, day shift only
- IMAT-1 deployed to Baton Rouge, LA
- IMAT-2 deployed to Houma, LA





Tropical Cyclone Ida – FEMA Region II

Lifeline Impacts: (FEMA Region II SLB Sep 8, 2021, 1:30 p.m. ET)

Food, Water, Shelter:

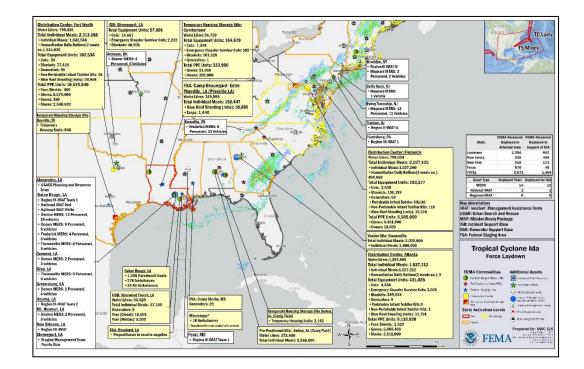
- NJ: Congregate shelters: 1 with 30 (+2) occupants; non-congregate shelters: 10 with 365 occupants (ARC Midnight Shelter Count as of 7:00 a.m. ET)
- NY: Congregate shelters: 1 with 30 (-12) occupants; non-congregate shelters: 12 +11) with 17 (+6) occupants (ARC Midnight Shelter Count as of 7:00 a.m. ET)

State / Local Response:

- NJ EOC at Partial Activation (Ida and COVID)
- NY EOC at Partial Activation (Ida and COVID)

FEMA / Federal Response:

- RRCC at Level III, 24/7, with ESFs 1, 7, 13
- IMAT deployed to NJ EOC; collateral IMAT deployed to Brooklyn, NY IOF
- LNOs deployed to NYC EOC; Westchester County, NY; NY state EOC, NJ EOC
- Emergency Declarations FEMA-3572-EM-NY and FEMA-3573-EM-NJ
- Major Disaster Declarations FEMA-4614-DR-NJ and FEMA-4615-DR-NY



NJ

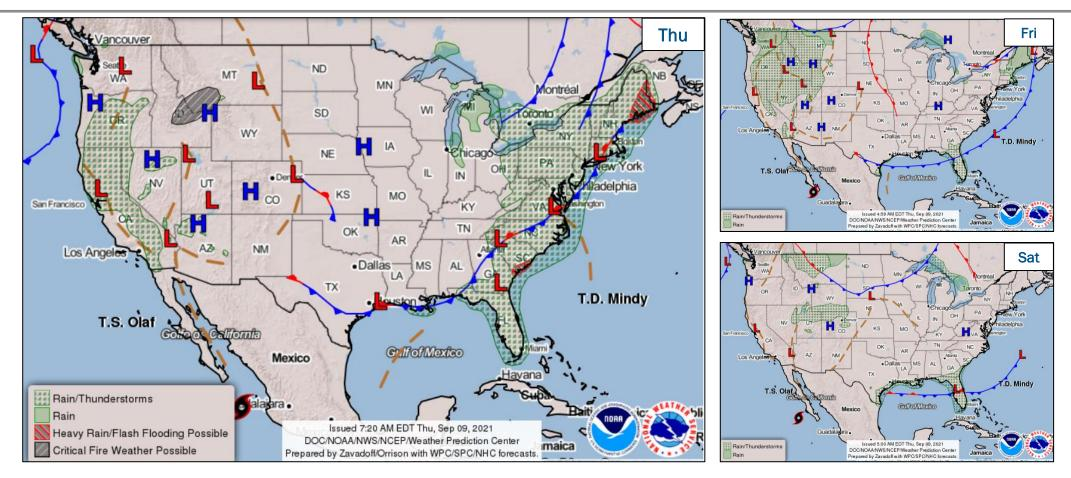
NY

X



97)

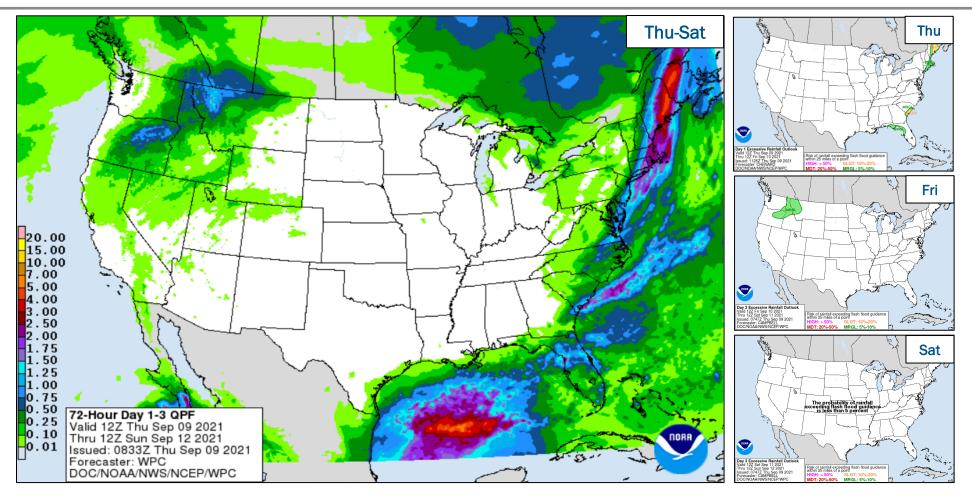
National Weather Forecast





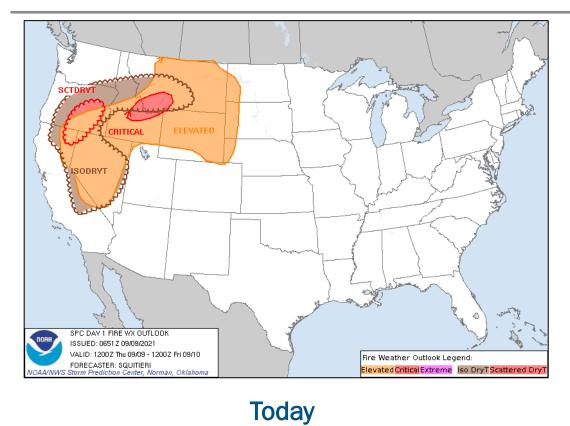
National Watch Center

Precipitation & Excessive Rainfall





Fire Weather Outlook



 SPC DAV2 FIRE WX DUTLOOK

 SPC DAV2 F

Tomorrow





National Watch Center

Space Weather Outlook

	Space Weather Activity	Geomagnetic Storms	Solar Radiation	Radio Blackouts		
Past 24 Hours	None	None	None	None		
Next 24 Hours None None None						
For further information on NOAA Space Weather Scales refer to: http://www.swpc.noaa.gov/noaa-scales-explanation						

For further information on Sunspot Activity refer to: https://www.swpc.noaa.gov/phenomena/sunspotssolar-cycle









Wildfire Summary

Fire Name	Iame FMAG #		es Percent	F ugarations	Structures (Homes / Other)		Fatalities	Regina Minimiper								
(County, ST)	FMAG #	Burned	Contained	Evacuations	Threatened	Damaged	Destroyed	/ Injuries	TWENTYFINE MILE							
Dixie	5400-FM-CA	CA 922,507 (+3,207)	59%	M: 519 (-453)	H: 1,904 (-4,023)	H: 56	H: 704	1/10	Montes							
(Plumas, CA)	5400-FINI-CA			V: 0	0: 31	0: 36	0: 578	т/тО								
Monument	5412-FM-CA	198,829	45% (+3)	M: 7,800 (+200)	H: 5,780	Н: З	H: 20	0/9	DIXE							
(Trinity, CA)	041211010/1	(+12,912)	40%(10)	V: 0	0: 4,800	0: 0	0: 30	0/9	0/0	0/0	0/3	0,0	0/0	0/5	0/5	
Caldor	5413-FM-CA	217,859	50%	M: 10,826 (-144)	H: 23,691	H: 52 (+1)	H: 778 (+2)	0/9(+2)	Prism CALIFORSINY Lis Veza Control of Contr							
(El Dorado, CA)		(+852)	00/0	V: 0	0: 956	0: 28	0: 220	0/0(12)	0,0(12)	0,0(12)				- / - (-/	- / - (/	Les Angeles Alizonal Alixed Al
Twenty-five		19,030	40%	M: 0	H: 688	Н: О	H: 2	0 (10	Discol B Paio Properti dy Refine Watch Center GB bases and a control of the second a							
Mile (Chelan, WA)	5414-FM-WA	(+1,166)	40%	V: 0	0: 84	0: 0	0: 12	0/19								
Schneider	5415-FM-WA	97,288	17%	M: 240	Н: О	Н: О	H: 0	0 / 7								
Springs (Yakima, WA)	3413-LIM-MA	(+3,082)	L1 70	V: 0	0: 0	0: 0	0: 0	0/7								

(Evacuations: M = Mandatory / V = Voluntary; Structures: H = Homes and Mixed Commercial/Residential / O = Non-residential Commercial/Other Minor Structures)



National Watch Center

Caldor Fire – California

<u>Situation</u>:. Interior islands continue to burn and smolder due to poor humidity; and smoke remains a factor within active fire zones and in nearby re-populated areas. As residents return home 3 out of 5 congregate shelters were closed yesterday. Crews are working along Highway 50 to support safe repopulation. Damage inspections are in progress with 99% of structures within the current fire perimeter having been inspected to date. Individual Assistance began virtual Preliminary Damage Assessments for El Dorado County. Increasing temperatures, higher winds, and thunderstorms forecast for later in the week may increase fire activity. *(FEMA-3571-EM-CA SLB as of 11:00 p.m. ET, Sep 8)*

Impacts:

Safety and Security:

- Evacuation orders continue to be downgraded or lifted (Caldor Fire SLB as of 11:00 p.m. ET) Food, Water, Shelter:
- 14 (+1) congregate shelters with 86 (-77) occupants; 5 (-2) non-congregate shelters with 8 (-5) occupants across CA and NV (ARC Midnight Shelter Count as of 7:00 a.m. ET)

Energy:

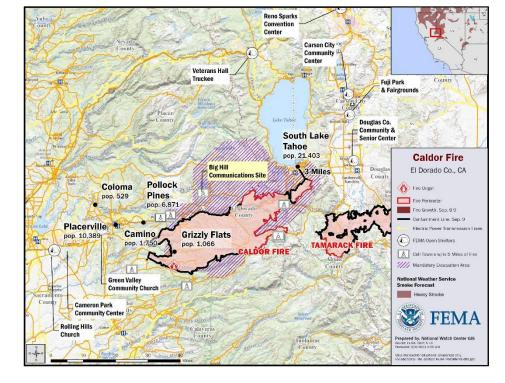
• 3,287 (+1,658) (2.7%) customers without power in El Dorado County (DOE Eagle-I as of 7:00 a.m. ET)

State / Local Response:

CA & NV EOCs at Full Activation (Wildfires and COVID); Governors issued States of Emergency

FEMA / Federal Response:

- Region IX RWC monitoring; IMAT-1 & IMAT-2 deployed to CA; LNOs deployed to CA and NV
- Region X IMAT deployed to NV
- FEMA Logistics Staging Management Team (SMT) deployed to Travis AFB, CA
- Incident Support Team (IST) deployed to Naval Air Station Fallon, NV
- NWC monitoring; NRCC at Level III, 24/7 (TC Ida)
- FEMA-4610-DR-CA approved for CA Wildfires; FEMA-3571-EM-CA approved for Caldor Fire





Joint Preliminary Damage Assessments

Decien	State /	Incident	IA	Number of (Counties	
Region	Location	incident	PA	Requested	Complete	Start – End
		Severe Storms and Flooding	IA	0	0	N/A
	NH	Jul 29-30	PA	2	0	TBD – TBD
		Severe Storms and Flooding	IA	0	0	N/A
		Jul 17-19	PA	3	2	8/4 – TBD
		Severe Storms and Flooding	IA	0	0	N/A
	MA	Jul 16-21	PA	5	0	8/10 - TBD
		Tropical Depression Ida	IA	6 (+1)	0	9/5 – TBD
	PA	Sep 1 and continuing	PA	0	0	N/A
		Tropical Depression Ida	IA	1	0	9/9-TBD
	III DE	Sep 1 and continuing	PA	0	0	N/A
	MD	Tropical Depression Ida	IA	2	0	9/13 - TBD
		Sep 1	PA	0	0	N/A
11/	V MS	Tropical Cyclone Ida	IA	8	0	9/9 -TBD
IV		Aug 29	PA	0	0	N/A
v	Red Lake	Tornado	IA	1	1	8/30 - 9/1
v	Nation	Jul 26	PA	1	0	8/30 – TBD
	UT	UT Flooding Jul 15-Aug 19	IA	7	0	8/24 – TBD
VIII			PA	7	0	8/24 – TBD
VIII	VIII MT	Richard Spring Wildfire	IA	0	0	N/A
		Aug 10 and continuing	PA	3	0	9/7- TBD
v		Bootleg Fire	IA	2	0	9/7 – TBD
	X OR	OR Jul 6		0	0	N/A

Declaration Approved – North Carolina

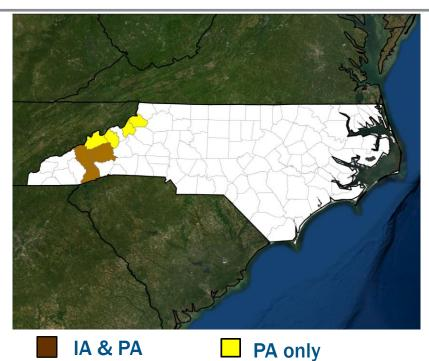
Declaration Type: Major Disaster Declaration – FEMA-4617-DR-NC Date Requested: Aug 27 Date Approved: Sep 8

Incident: Remnants of Tropical Storm Fred Incident Period: Aug 16–18, 2021

Provides:

- IA: 3 counties
- PA: 7 counties
- Hazard Mitigation: Statewide

FCO: John F. Boyle





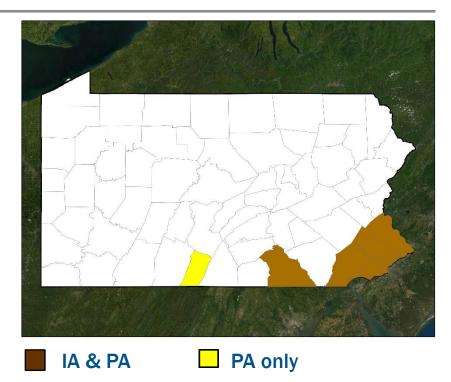
Declaration Request – Pennsylvania

Declaration Type: Major Disaster Declaration **Requested:** Sep 8

Incident: Remnants of Tropical Storm Ida Incident Period: Aug 31- Sep 5, 2021

Requested:

- IA: 6 counties
- PA: 7 counties
- Hazard Mitigation: For the entire commonwealth





Declaration Requests in Process – 3

State / Tribe / Territory – Incident Description	Туре	IA	PA	HM	Requested
Fort Peck Assiniboine & Sioux Tribes – Severe Storm, Straight-line Winds, and Flooding	DR	Х		Х	Aug 3
NC – Tropical Storm Fred- Approved	DR	Х	X	Х	Aug 27
AZ – Severe Storms and Flooding	DR		X	Х	Sep 2
PA – Remnants of Tropical Storm Ida	DR	Х	X	X	Sep 8

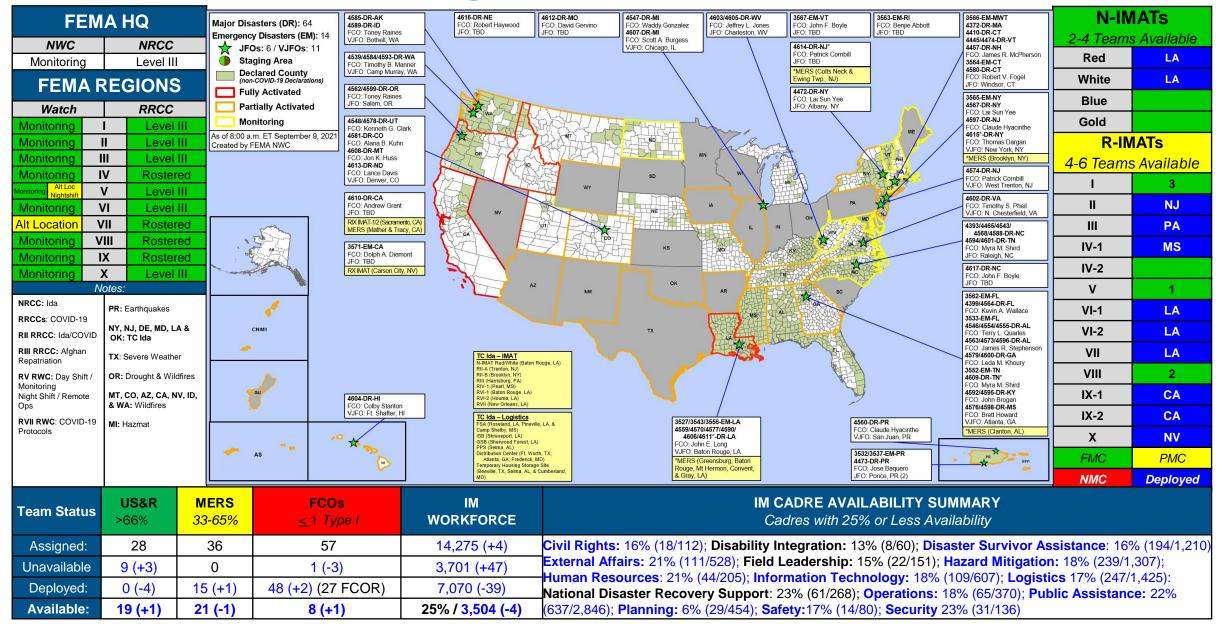


Declaration Amendments

Declaration	Number	Issued	Action
FEMA-3569-EM-MS	2	8 Sep	Closes the incident period effective September 1, 2021
FEMA-3569-EM-MS	3	3 Sep	Appoints Brett H. Howard as FCO
FEMA-3572-EM-NY	1	8 Sep	Closes the incident period effective September 3, 2021
FEMA-3573-EM-NJ	1	8 Sep	Closes the incident period effective September 3, 2021
Amendments for 59 COVID-19 Declarations	Various	5 Aug	Adds Hazard Mitigation statewide



FEMA Common Operating Picture





Helping people before, during, and after disasters.



Scan to subscribe to this briefing.